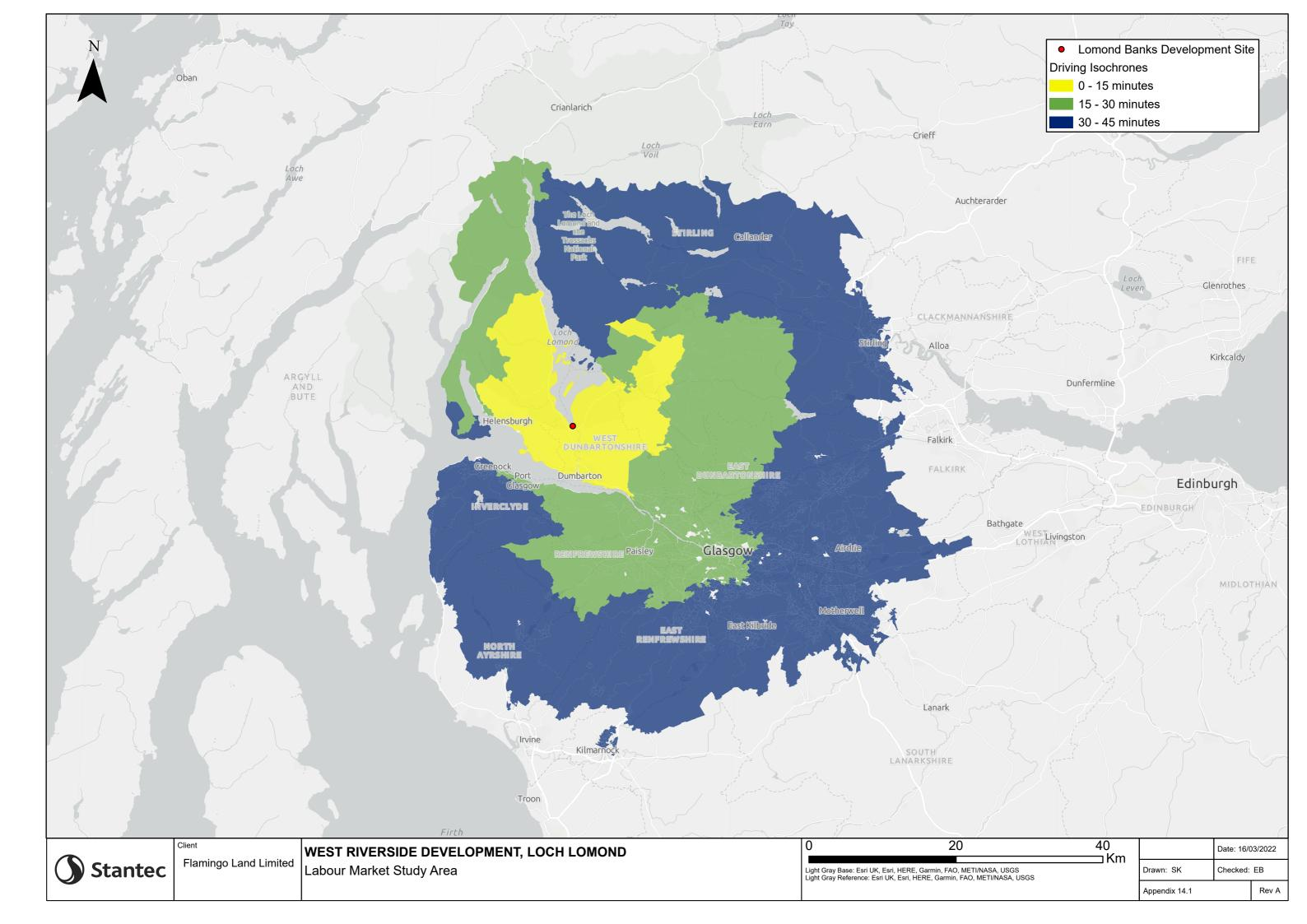
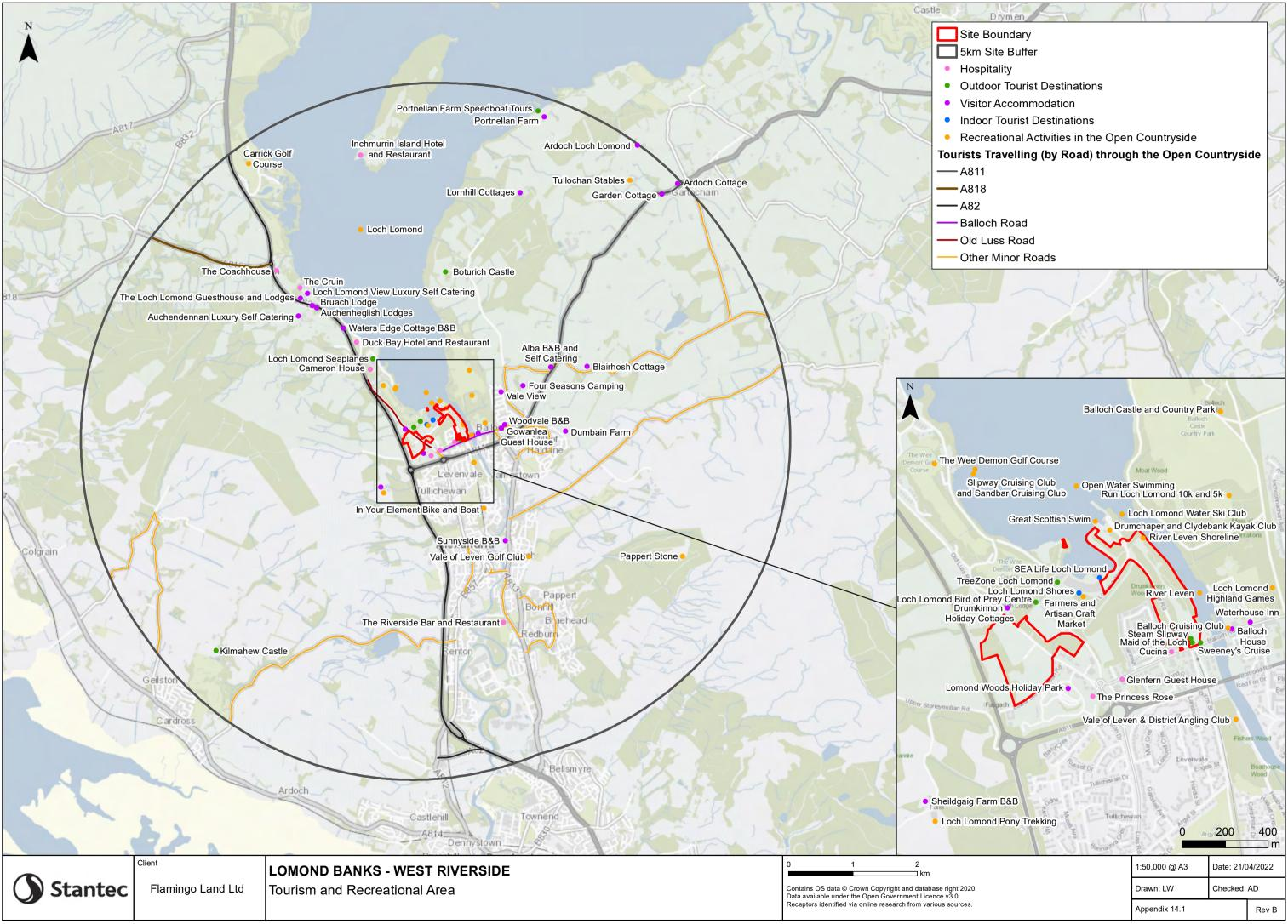
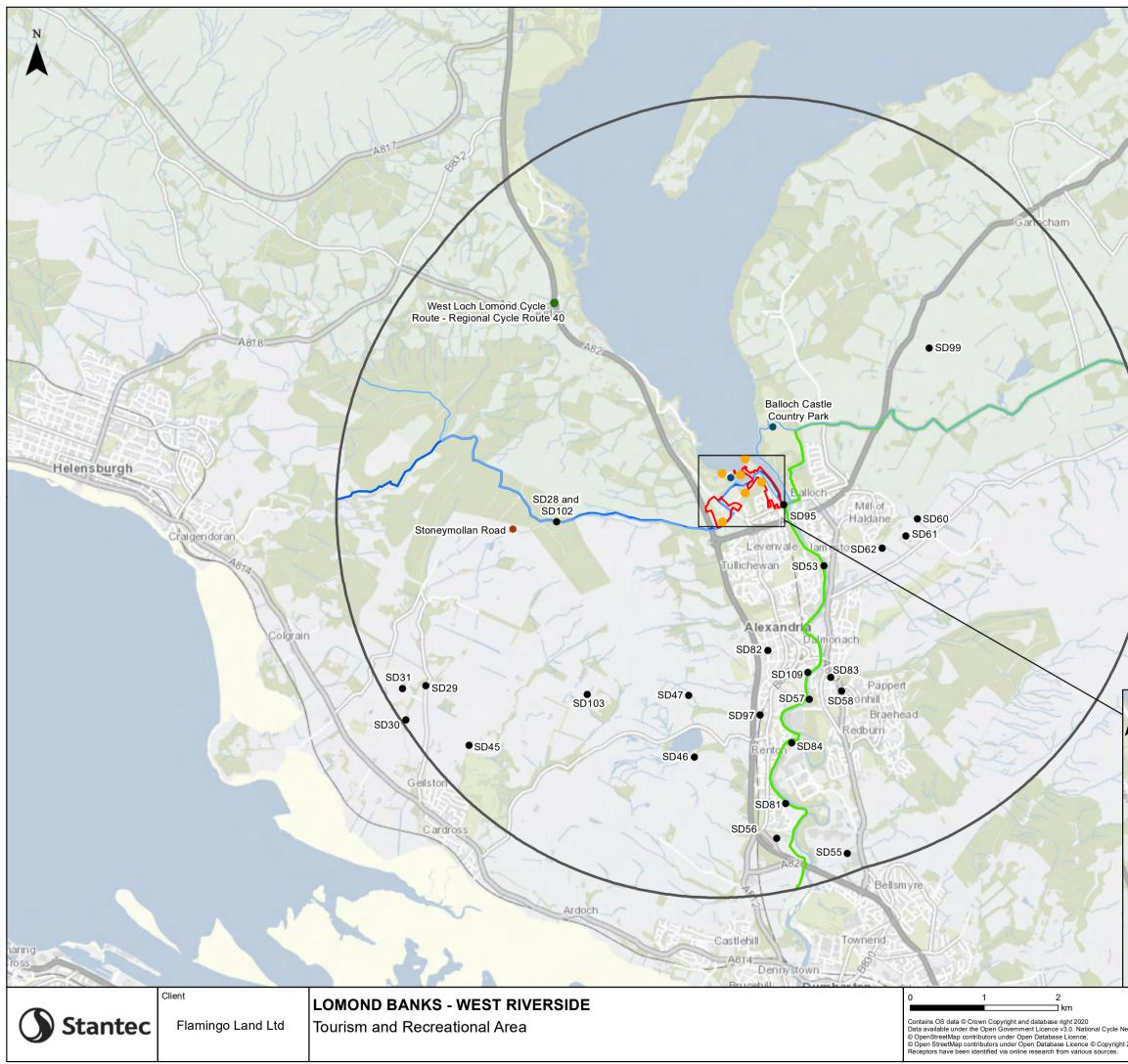


## Appendix 14 – Socio-economics, Tourism & Recreation

14.1 Figures







-	O-all			
2	Site Boundary	6		
0	5km Site Buffer	1		
2	<ul> <li>Informal Open Access Site</li> </ul>			
3	Principle Walking Route			
1	— John Muir Way	1		
K		S		
F	<ul> <li>Promoted Path Location</li> </ul>	4		
	Heritage Path	2		
	Heritage Path Location	5		
	Cycle Path	-		
		48		
	West Loch Lomond Cycle Route - Regional			
_	Cycle Route 40			
	Rights of Way			
Ç.,	<ul> <li>Rights of Way Location</li> </ul>			
		-/		
1	( the full	1		
		5		
		/		
2	milli - 1	-		
	124 20			
	1251 227	1		
	mile Vinter			
	1 1 m h			
	S Martin	1		

* 155	51	~	1
N Duncan Mill Memorial Slips Drumkinnon Bay Beach (North)		each	
Pie	/oodland East of er Road (including even Riverside)	ai nan Ri	
Woodbank House Parkland	Induction	Craiglomond	200 m
	1:50,000 @ A3	Date: 21/0	04/2022
etwork © Department for Transport 2022.	Drawn: LW	Checked: AD	
2022 - The Long Distance Walkers Association.	Appendix 14.1		Rev B